

FOR LEASE



Property Features

Building Size: 7,787sf

Lot Size: 40,239sf

Zoning: B3

Available Suite Information

Suite: 101 (1,317sf)

Offered at: \$2.75/psf NNN Available 6/1/22 (maybe

earlier with current tenant approval)

Lease Type/Features: NNN Lease and tenant pays all


utilities

CURT NADING, PRESIDENT CURT@CREALASKA.COM

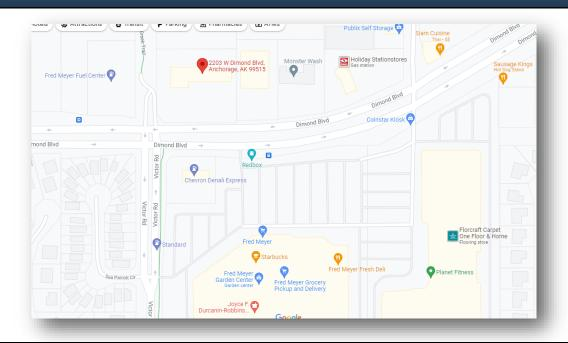
SEASON BAKER SEASON@CREALASKA.COM

COMMERCIAL REAL ESTATE ALASKA
341 w. Tudor, Suite 103, Anchorage, AK 99503 |
(907) 261-7302





AREA PHOTOS



CURT NADING, PRESIDENT CURT@CREALASKA.COM

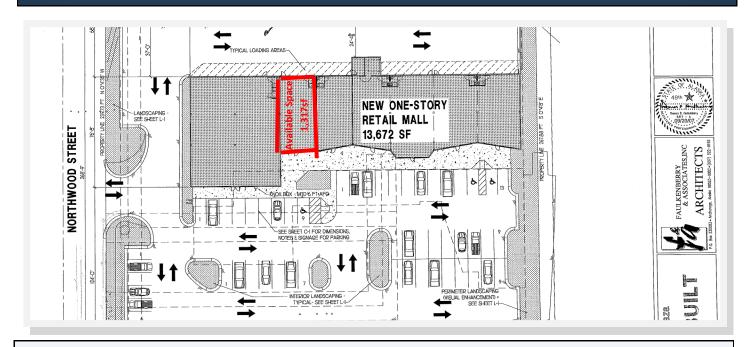
SEASON BAKER SEASON@CREALASKA.COM

COMMERCIAL REAL ESTATE ALASKA
341 w. Tudor, Suite 103, Anchorage, AK 99503 |
(907) 261-7302





SUITE: 101



CURT NADING, PRESIDENT CURT@CREALASKA.COM

SEASON BAKER SEASON@CREALASKA.COM

COMMERCIAL REAL ESTATE ALASKA
341 w. Tudor, Suite 103, Anchorage, AK 99503 |
(907) 261-7302



Zoning: B-3

D. B-3: General Business District

Purpose

The B-3 district is intended primarily for general commercial uses in commercial centers and areas exposed to heavy traffic. These commercial uses are intended to be located on arterials, or within commercial centers of town, and to be provided with adequate public services and facilities. They are subject to the public view and should provide an attractive appearance with landscaping, sufficient parking, and controlled traffic movement. Environmental impacts should be minimized. Abutting residential areas should be protected from potentially negative impacts associated with commercial activity. While B-3 district areas shall continue to meet the need for auto-related and other auto-oriented uses, it is the municipality's intent that the B-3 district also shall provide for safe and convenient personal mobility in other forms. Planning and design shall accommodate pedestrians and bicyclists. In addition to a wide range of commercial office, retail and commercial services, other use categories such as residential and community uses, and mixed-use projects, are allowed.

2. District-Specific Standards

Residential in B-3

Residential household living uses in the B-3 district shall be subject to the R-4 related FAR provisions in subsection 21.04.020l.2.c. The building height increase of subsection 21.04.020H.2.d. is available to residential household living uses in the B-3 district.

Height Increase Permitted

Buildings in the B-3 district may exceed the maximum height established for areas outside of Midtown in table 21.06-2, up to a maximum height of 60 feet, subject to the following:

- The development shall be within an area designated by the comprehensive plan as a commercial center or other type of urban center above the neighborhood scale.
- The development shall be subject to administrative site plan review and section 21.07.070, Neighborhood Protection.

c. Conditional Height Increase

Buildings in the B-3 district may exceed the height increase permitted in subsection 2.b. above, up to a maximum height of 75 feet, subject to a conditional use review and the following additional approval criteria:

ZONING: B-3 (CONTINUED)

Chapter 21.04: Zoning Districts Sec.21.04.030 Commercial Districts

- The development is within an area designated by the comprehensive plan as a commercial center, town center, or other type of urban center above the neighborhood scale.
- The building height, massing, and intensity of use is consistent with any applicable area-specific element of the comprehensive plan.
- iii. The building complies with subsections 21.04.030G.3. and 7., and any additional placement and orientation conditions determined by the conditional use review.
- Mixed-use development in this district shall follow the standards of subsection H. below.

3. District Location Requirements

- a. Establishment of the B-3 district or changes to existing B-3 district boundaries shall meet the general rezoning criteria of this code and shall not be expanded along street corridors or into surrounding neighborhoods unless consistent with the comprehensive plan.
- b. Future rezonings to B-3 shall take into consideration the desirability of B-3 being located on arterials and being served with adequate public services and facilities.

DISCLAIMER

The information contained herein was obtained from the Owner, and other various private and governmental sources deemed reliable at the time of preparation, but is subject to errors, omissions, change of price, other terms, prior sale, or withdrawal from market without notice. Commercial Real Estate Alaska makes no warranties, either expressed or implied, as to the completeness or accuracy of any information contained herein. The reader is hereby encouraged to verify all information presented in this package for accuracy. The reader is also encouraged to check with their CPA and/or attorney for any tax liability or legal implications.

The recipient of these marketing materials agree that the Owner and Commercial Real Estate Alaska and their Licensee(s)s, shall not have any liability to the recipient of these marketing materials as a result of their use. It is understood that the recipient is expected to perform, and is responsible for, such due diligence investigations and inspections of the subject property, including investigations of any environmental conditions, as the recipient deems necessary or desirable and as permitted by agreement by the Owner.

By acceptance of these marketing materials, the recipient acknowledges and agrees to bear all risk for any inaccuracies or omissions and to hold Commercial Real Estate Alaska and their Licensee(s) harmless therefrom.

Tenant responsible to conduct own due diligence including suitability for intended purpose.

- a. Tenant is advised to research land use, building regulations, zoning, CC&R's, utility locations, code compliance, status of permits issued, availability and cost of insurance, the possible existence of mold or asbestos or radon or other substances/gases known to cause health issues, and any other issues which may affect the Property and/or the Tenant's intended use of the Property.
- b. <u>TITLE 21 ZONING REWRITE EFFECTIVE 1/1/2014</u>. The Anchorage Assembly approved a comprehensive rewrite of Title 21, which took effect on January 1, 2014. The implementation of this rewrite may have resulted in material changes to the specific regulations and use restrictions that applied to the subject property prior to the rewrite implementation and it is your responsibility to research and confirm that the use you intend to put the property and the improvements associated therewith comply with all applicable codes and regulations pertaining thereto. Portions of the Title 21 Zoning regulations may be included in this marketing package for demonstration purposes, however, other portions of the Title 21 Zoning regulations not included may be applicable to the subject property as well. You are strongly encouraged to research the full applicability of current Title 21 Zoning regulations governing the subject property by contacting the Municipality of Anchorage Planning and Zoning Department (907) 343-7921, or online at https://www.muni.org/Departments/OCPD/Planning/Projects/t21/Pages/Title21Rewrite.aspx