

FOR LEASE



High Visibility and Traffic Count

Zoning: B-3

Available Suite Information

Offered at: \$2.25psf

Suite 105: Approx. 1,532sf Suite 106: Approx. 1,608sf

Tenant pays pro rata property taxes, insurance & gas



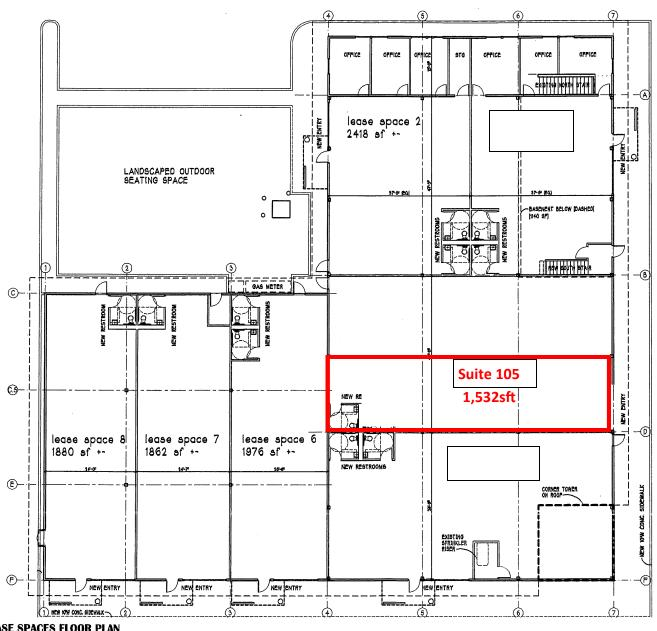
CURT NADING, PRESIDENT CURT@CREALASKA.COM

SEASON BAKER SEASON@CREALASKA.COM

COMMERCIAL REAL ESTATE ALASKA
341 w. Tudor, Suite 103, Anchorage, AK 99503 |
(907) 261-7302



SUITE: 105



LEASE SPACES FLOOR PLAN

| SCALE: 1/8" = 1'-0" [24x36 FORMAT] | SCALE: 1/16" = 1'-0" [11x17 FORMAT]

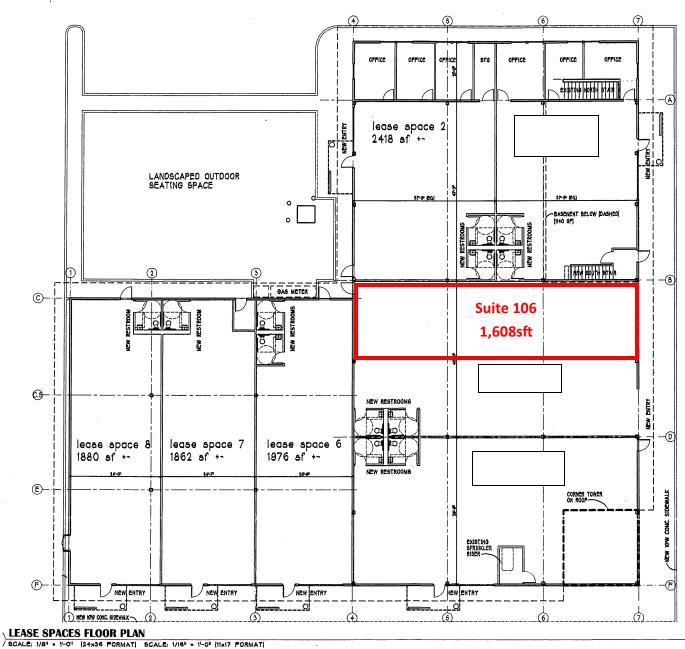
CURT NADING, PRESIDENT CURT@CREALASKA.COM SEASON BAKER SEASON@CREALASKA.COM

COMMERCIAL REAL ESTATE ALASKA 341 w. Tudor, Suite 103, Anchorage, AK 99503 | (907) 261-7302





SUITE: 106



SCALE: 1/8" * 1'-0" (24x36 FORMAT) SCALE: 1/18" * 1'-0" (11x17 FO

CURT NADING, PRESIDENT SEASO CURT@CREALASKA.COM SEASO

SEASON BAKER SEASON@CREALASKA.COM

COMMERCIAL REAL ESTATE ALASKA
341 W. TUDOR, SUITE 103, ANCHORAGE, AK 99503 |
(907) 261-7302





4/13/2016

MyNeighborhood Anchorage Alaska

www.muni.org


Education Health & Family **Local Services** Political Property Info Public Safety

Recreation

New Search

Help / FAQs About My Neighborhood







Local Services results for 2421 E TUDOR RD, Anchorage, AK 99507

Electric Service Provider: Municipal Light and Power

Refuse Collection: Alaska Waste Service Area

Bus Routes: 1 2 3 13 36 45 75 102

Bus Tracker

Road Service Information: Service Area Type: ROADS AND DRAINAGE SERVICE AREA Service Area Name: ANCHORAGE Street Maintenance

Area-Wide Results:

Gas: Enstar Natural Gas Company

3000 Spenard Rd

Water: Anchorage Water and Wastewater Utility

3000 Arctic Blvd

Refuse: Anchorage Landfill

Cable:

Alaska Communications Systems (ACS) General Communications Inc (GCI)

600 Telephone Ave 2800 C St

15500 E Eagle River Loop Rd

Unicom Inc

600 Telephone Ave 1029 W 3rd Ave 4300 B St 2301 Spar Ave 2800 C St

Telephone:
Alaska Communications Systems (ACS)
Alaska Fiber Star
Arctic Slope Telephone Association Cooperative
Denali Telecommunications Inc
General Communications Inc (GCI)
Matanuska Telephone Association
Histora Inc

12110 Business Blvd 5450 A St

Links to Other City Information and Services: Adult And Child Care Bus Service Municipal Libraries Road Work Snowplow/Sweep Map Transportation Planning

4700 Elmore Road Anchorage, Alaska 99507 Disclaimer | Privacy Statement | Help | (c)2005 MOA | Feedback

Zoning: B-3

Chapter 21.04: Zoning Districts Sec.21.04.030 Commercial Districts

c. Mixed-Use Development

Mixed-use development in this district shall comply with the standards of subsection G. below.

d. Nursing Facilities

Nursing facilities with up to 16 residents are a permitted use in the B-1B district. Nursing facilities with more than 16 residents are allowed by conditional use approval in the B-1B district.

3. District Location Requirements

In addition to the general rezoning criteria, the following requirements shall apply in the creation or expansion of the B-1B district:

- a. The minimum contiguous area for a B-1B district shall be two acres.
- b. The maximum contiguous area for a B-1B district shall be 20 acres.

D. B-3: General Business District

1. Purpose

The B-3 district is intended primarily for general commercial uses in commercial centers and areas exposed to heavy traffic. These commercial uses are intended to be located on arterials, or within commercial centers of town, and to be provided with adequate public services and facilities. They are subject to the public view and should provide an attractive appearance with landscaping, sufficient parking, and controlled traffic movement. Environmental impacts should be minimized. Abutting residential areas should be protected from potentially negative impacts associated with commercial activity. While B-3 district areas shall continue to meet the need for auto-related and other auto-oriented uses, it is the municipality's intent that the B-3 district also shall provide for safe and convenient personal mobility in other forms. Planning and design shall accommodate pedestrians and bicyclists. In addition to a wide range of commercial office, retail and commercial services, other use categories such as residential and community uses, and mixed-use projects, are allowed.

2. District-Specific Standards

a. Residential in B-3

Residential household living uses in the B-3 district shall be subject to the R-4 related FAR provisions in subsection 21.04.020I.2.c. The building height increase of subsection 21.04.020H.2.d. is available to residential household living uses in the B-3 district.

b. Height Increase Permitted

Buildings in the B-3 district may exceed the maximum height established for areas outside of Midtown in table 21.06-2, up to a maximum height of 60 feet, subject to the following:

- i. The development shall be within an area designated by the comprehensive plan as a commercial center or other type of urban center above the neighborhood scale.
- **ii.** The development shall be subject to administrative site plan review and section 21.07.070, *Neighborhood Protection*.

c. Conditional Height Increase

Buildings in the B-3 district may exceed the height increase permitted in subsection 2.b. above, up to a maximum height of 75 feet, subject to a conditional use review and the following additional approval criteria:

Zoning: B-3

Chapter 21.04: Zoning Districts Sec.21.04.030 Commercial Districts

- i. The development is within an area designated by the comprehensive plan as a commercial center, town center, or other type of urban center above the neighborhood scale.
- ii. The building height, massing, and intensity of use is consistent with any applicable area-specific element of the comprehensive plan.
- iii. The building complies with subsections 21.04.030G.3. and 7., and any additional placement and orientation conditions determined by the conditional use review.
- d. Mixed-use development in this district shall follow the standards of subsection H. below.

3. District Location Requirements

- a. Establishment of the B-3 district or changes to existing B-3 district boundaries shall meet the general rezoning criteria of this code and shall not be expanded along street corridors or into surrounding neighborhoods unless consistent with the comprehensive plan.
- **b.** Future rezonings to B-3 shall take into consideration the desirability of B-3 being located on arterials and being served with adequate public services and facilities.

E. RO: Residential Office District

1. Purpose

The RO district is intended to provide areas for professional, business, and medical service (outpatient) office uses, or areas with a compatible mix of office and residential uses. The district provides for small- to medium-sized office buildings, often in transition locations between residential areas and more intense commercial uses and road traffic, or in commercial locations inappropriate for auto-oriented retail uses or intense mixed-uses. The district allows multifamily residential, group living, and visitor accommodations.

2. District-Specific Standards

a. Limitations on Retail Uses

Any uses allowed by table 21.05-1 and categorized by this code as "entertainment and recreation," "personal services, repair, and rental," or "food and beverage service" may be located in the RO district only within a building that also contains office, health services, and/or residential uses, except that "food and beverage kiosk" may be located in a stand-alone building on those lots with frontage on a street of collector classification or higher. Such commercial uses shall be limited to 25 percent of the gross floor area of the building. No outdoor storage or merchandise display is allowed.

b. Limitations on Visitor Accommodations

Any uses categorized by this code as "visitor accommodations" and allowed by table 21.05-1 shall comply with the multifamily residential design standards set forth in subsection 21.07.110C.

c. Residential in RO

Residential household living uses in the RO district shall be subject to the R-4 related FAR provisions in subsection 21.04.020I.2.c. The building height increase of subsection 21.04.020H.2.d. is available to residential household living uses in the RO district.

d. Conditional Building Height Increase

Buildings with nonresidential or group living uses in the RO district may exceed the maximum height established in table 21.06-2, up to a maximum total height of 65

DISCLAIMER

The information contained herein was obtained from the Owner, and other various private and governmental sources deemed reliable at the time of preparation, but is subject to errors, omissions, change of price, other terms, prior sale, or withdrawal from market without notice. Commercial Real Estate Alaska makes no warranties, either expressed or implied, as to the completeness or accuracy of any information contained herein. The reader is hereby encouraged to verify all information presented in this package for accuracy. The reader is also encouraged to check with their CPA and/or attorney for any tax liability or legal implications.

The recipient of these marketing materials agree that the Owner and Commercial Real Estate Alaska and their Licensee(s)s, shall not have any liability to the recipient of these marketing materials as a result of their use. It is understood that the recipient is expected to perform, and is responsible for, such due diligence investigations and inspections of the subject property, including investigations of any environmental conditions, as the recipient deems necessary or desirable and as permitted by agreement by the Owner.

By acceptance of these marketing materials, the recipient acknowledges and agrees to bear all risk for any inaccuracies or omissions and to hold Commercial Real Estate Alaska and their Licensee(s) harmless therefrom.

Tenant responsible to conduct own due diligence including suitability for intended purpose.

- a. Tenant is advised to research land use, building regulations, zoning, CC&R's, utility locations, code compliance, status of permits issued, availability and cost of insurance, the possible existence of mold or asbestos or radon or other substances/gases known to cause health issues, and any other issues which may affect the Property and/or the Tenant's intended use of the Property.
- b. <u>TITLE 21 ZONING REWRITE EFFECTIVE 1/1/2014</u>. The Anchorage Assembly approved a comprehensive rewrite of Title 21, which took effect on January 1, 2014. The implementation of this rewrite may have resulted in material changes to the specific regulations and use restrictions that applied to the subject property prior to the rewrite implementation and it is your responsibility to research and confirm that the use you intend to put the property and the improvements associated therewith comply with all applicable codes and regulations pertaining thereto. Portions of the Title 21 Zoning regulations may be included in this marketing package for demonstration purposes, however, other portions of the Title 21 Zoning regulations not included may be applicable to the subject property as well. You are strongly encouraged to research the full applicability of current Title 21 Zoning regulations governing the subject property by contacting the Municipality of Anchorage Planning and Zoning Department (907) 343-7921, or online at https://www.muni.org/Departments/OCPD/Planning/Projects/t21/Pages/Title21Rewrite.aspx